Maximum Marks: 100

Time: 3 Hours, 15 Minutes

Instructions:

SOCIAL STUDIES, Paper-I & II

(English Version)

1.	In the duration of 3 hours, 15 minutes, 15 minutes of time is allow the question paper.	tted to read
2.	All answers shall be written in the answer booklet only.	
3.	Question paper consists of 4 Sections and 33 Questions.	
4.	Internal choice is available in Section IV only.	
5.	Answers shall be written neatly and legibly.	
	SECTION I	$12 \times 1 = 12$
Not	tes: 1. Answer all the questions.	
	2. Each question carries 1 mark.	
1.	What are called 'Duns'?	
2.	Call Center Employee : Service Sector : : Fisherman :?	
_		
3.	Expand A.G.W.	
4.	What is meant by Sex Ratio?	
		m
	1	Turn ()ver

- 5. Mention the most common reasons for males and females to migrate.
- **6.** "We will drown, but we will not move!" Who wrote these words and to whom?
- 7. What is the name of the last Tsar of Russia?
- 8. Match the 'Agent Orange' with one of the following:
 - a) Plant Killer
 - b) Silent Spring
 - c) Chipko Movement
- 9. Who succeeded Jawaharlal Nehru as Prime Minister?
- 10. Which International Organization is connected with the given logo?



11. Plot the below information on a bar graph:

Seat share in 1952 Elections

Indian National Congress	364
People's Democratic Front	38

12. Arrange the following from the West to the East:

Austria, Japan, In	dia, China
--------------------	------------

SECTION II

 $8 \times 2 = 16$

- **Notes:** 1. Answer all the questions.
 - 2. Each question carries 2 marks.
- 13. What is 'Site' in view of Settlements?
- 14. Comment on the conditions of small farmers in India.
- 15. Based on the information given below, write your observations.

Employment in Various Sectors

Year	Agriculture	Industry	Services
1972–73	74%	11%	15%
2009–10	53%	22%	25%

3

Turn Over

16. Observe the given map:



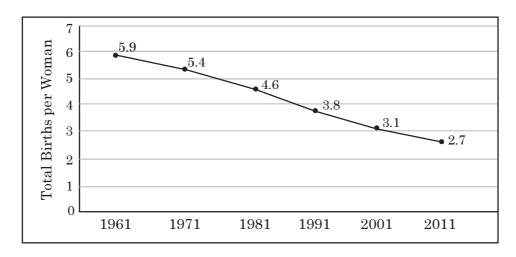
Que.: Name any four states in which migration takes place.

- 17. Write any two benefits of Lok Adalat.
- 18. What is meant by Coalition Government?
- 19. How many States and Union Territories are there in India today?
- 20. Appreciate the 'Meira Paibi Movement'.

Notes: 1. Answer all the questions.

- 2. Each question carries 4 marks.
- 21. Explain Environment's Source Function and Sink Function.
- **22.** Why are the people migrating from rural areas to urban areas?
- 23. Write your observations from the given graph.

Fertility Rate in India 1961 - 2011



- 24. Explain the uses of Public Distribution System.
- 25. What are the immediate causes of the First and Second World Wars?
- **26.** What were the difficulties faced in the conduct of First General Elections in India?

5 Turn Over

27. Observe the given map and answer the following questions.



- i) Who occupied more region?
- ii) Name the river in the map.
- 28. The Twentieth Century is called 'The Age of Extremes'. Why?

SECTION IV

 $5 \times 8 = 40$

- **Notes:** 1. Answer all the questions.
 - 2. Each question carries 8 marks.
 - 3. Each question has internal choice.
- **29.** a) What are the differences between Eastern Coastal Plain and Western Coastal Plain?


OR

- b) In What ways was the emergency period a set back to Indian democracy.
- **30.** a) Explain about the impact of Globalization on India.

OR

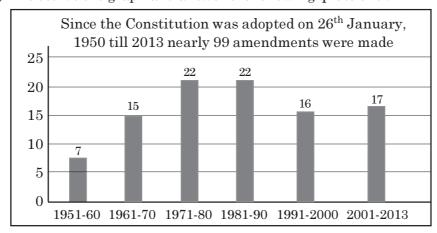
b) Explain about the relations between India and China.

31. a) Plot the information given in the following pie graphs in a table and write your observation.



OR

b) Observe the graph and answer the following questions:



- i) How many amendments were made till 2013?
- ii) In which decades, more amendments were made?
- iii) In which year did the Constitution come into force?
- iv) Show the particulars given in the graph in tabular form.

7 Turn Over

21E	21E & 22E					
32.	a)	Increasing urbanization is not just about greater opportunities for people and economy. It aslo results in many problems - Comment.				
				OR		
	b)	"Wa	r is al	lways destructive". Comment.		
33.	A)	Loca	ate th	e following in the given outline	map	of India
		a)	i)	Vindhya Ranges		
			ii)	Krishna River		
			iii)	Sikkim		
			iv)	Thar Desert		
				OR		
		b)	i)	Aravalis		
			ii)	Godavari River		
			iii)	Andaman & Nicobar Islands		
			iv)	Tropic of Cancer		
	B)	Loca	ate th	e following in the given outline	map	of World.
		a)	i)	Bay of Bengal	ii)	Turkey
			iii)	Australia	iv)	Germany
				OR		
		b)	i)	Indian Ocean	ii)	Nigeria
			iii)	Vietnam	iv)	France

SSC PUBLIC EXAMINATIONS - 2023

SOCIAL STUDIES - MARKS DIVISION

(PAPER I & II)

Time: 3.15 min	Max Marks: 100

SECTION I (OBJECTIVE QUESTIONS):

NO OF QUESTIONS (1-12)	SYLLABUS	MARKS
6	Paper I (Lessons 1 -12)	6 X 1 = 6Marks
6	Paper II (Lessons 13 -22)	6 X 1 = 6Marks
		TOTAL: 12 x 1 = 12M

SECTION II (VERY SHORT ANSWER QUESTIONS):

NO OF QUESTIONS (13-20)	SYLLABUS	MARKS
4	Paper I (Lessons 1 -12)	4 X 2 = 8 Marks
4	Paper II (Lessons 13 -22)	4 X 2 = 8 Marks
		TOTAL: 8 x 2 = 16 M

SECTION III (SHORT ANSWER QUESTIONS)

NO OF QUESTIONS(21-28)	SYLLABUS	MARKS
4	Paper I (Lessons 1 -12)	4 X 4 = 16Marks
4	Paper II (Lessons 13 -22)	4 X 4 = 16Marks
		TOTAL: 8 x 4 = 32M

SECTION IV (ESSAY TYPE QUESTIONS)

NO OF QUESTIONS(29-33)	SYLLABUS	MARKS
2	Paper I (Lessons 1 -12)	2 X 8 = 16Marks
2	Paper II (Lessons 13 -22)	2 X 8 = 16Marks
1 (MAP POINTING) (Q 33A & 33 B)	Paper I & Paper II (LESSONS 1 – 12 & 13 - 22)	4 + 4 = 8 Marks
		TOATAL: 5 X 8 = 40 M

SECTION WISE QUSTIONS & MARKS:

SECTION	QUESTION NO	MARKS
1	1 - 12	12 X 1 = 12 M
II	13 - 20	8 X 2 = 16 M
III	21 - 28	8 X 4 = 32 M
IV	29 - 33	5 X 8 = 40 M
	TOTAL: 33 QUESTIONS	100 MARKS

WEIGHTAGE FOR ACADEMIC STANDARDS:

ACADEMIC STANDARD	WEIGHTAGE	MARKS
I (CONCEPTUAL UNDERSTANDING)	40%	40
II (INTERPRETATION)	10%	10
III (INFORMATION SKILLS)	15%	15
IV (CURRENT ISSUES)	10%	10
V(MAPPING SKILLS)	15%	15
VI (APPRECIATION & SENSITIVITY)	10%	10
	TOTAL: 100%	100 MARKS